# Waste Isolation Pilot Plant Environmental Monitoring Plan

# United States Department of Energy Waste Isolation Pilot Plant

**Revision 8** 

January 2013



This document supersedes DOE/WIPP-99-2194, Rev.7

This document has been submitted as required to:

U.S. Department of Energy Office of Scientific and Technical Information PO Box 62 Oak Ridge, TN 37831 (865) 576-8401

Additional information about this document may be obtained by calling 1-800-336-9477.

Unlimited, publicly available full-text scientific and technical reports produced since 1991 are available online at Information Bridge (www.osti.gov/bridge).

U.S. Department of Energy and its contractors may obtain full-text reports produced prior to 1991 in paper form, for a processing fee, from:

U.S. Department of Energy Office of Scientific and Technical Information P.O. Box 62 Oak Ridge, TN 37831-0062 Phone: (865) 576-8401

Fax: (865) 576-5728 Email: reports@osti.gov

Available for sale to the public from:

U.S. Department of Commerce National Technical Information Service 5301 Shawnee Rd Alexandra, VA 22312 Phone: (800) 553-6847 or (703) 605-6000

Fax: (703) 605-6900 Email: info@ntis.gov

#### **TABLE OF CONTENTS**

CHAN	IGE HI	STORY SUMMARY	5		
ACRO	YNMS	AND ABBREVIATIONS	6		
1.0	INTRODUCTION				
2.0	PROJECT DESCRIPTION				
3.0	SITE CHARACTERISTICS 3.1 Geography 3.2 Geology 3.3 Climate				
4.0	DOSE	CALCULATIONS	16		
5.0	5.1 5.2	RONMENTAL MONITORING PROGRAM. Guidelines	17 18 19 20 21 21 22 22 24 25 26 26		
	5.4 5.5	Land ManagementOil and Gas Surveillance			
6.0	DATA 6.1 6.2 6.3 6.4 6.5 6.6	ANALYSIS  Accuracy Temporal and Spatial Analysis Distributions and Descriptive Statistics Data Anomalies Data Comparisons Laboratory Procedures	37 39 39 40		

	6.7	Sample Handling	40
7.0		ITY ASSURANCE  Goal  Program Elements/Criteria  7.2.1 Program  7.2.2 Personnel Training and Qualification  7.2.3 Quality Improvement  7.2.4 Documents and Records  7.2.5 Work Processes  7.2.6 Design  7.2.7 Procurement	41 42 43 43 44 45 46
		7.2.7 Procurement  7.2.8 Inspection and Acceptance Testing	47 47
REFE	RENC	ES	49
		TABLE OF FIGURES	
Figure Figure Figure Figure Figure Figure Figure	e 3-2 - e 3-3 - e 5-1 - e 5-2 - e 5-3 - e 5-4 - e 5-5 - e 5-6 - e 5-7 -	Location of the WIPP Site  Plat of the WIPP Site  Generalized Stratigraphy of the WIPP Site  Air Sampling Sites  Vegetation/Soil Sampling Sites  Surface Water Sampling Sites  Groundwater Level Surveillance Wells  Groundwater Sampling Locations  Sediment Sampling Sites  Location of Shallow Subsurface (SSW) Water Wells (Piezometers  PZ-01 through 15, C-2811, C-2505, C-2506, C-2507).	14 15 30 31 32 33 34
		LIST OF TABLES	
		Environmental Monitoring Sampling EMP Analytical Array	

#### **CHANGE HISTORY SUMMARY**

REVISION NUMBER	DATE ISSUED	DESCRIPTION OF CHANGES
5	12/29/10	Changed Module V to Part 5 in references to the HWFP
6	12/21/11	Numerous changes throughout the document. Major changes include:
		Deleted Preface section.
		Introduction: inserted Environmental Radiological Protection Program references to define DOE Order 458.1 program elements at WIPP.
		Section 4.0, Dose Calculations – updated cite of the WIPP DSA.
		<ul> <li>Section 5.3.2, name changed to VOC, Hydrogen, and Methane Monitoring and information changed to current requirement verbiage.</li> </ul>
		Updated Table 5-1 and 5-2.
		<ul> <li>Updated Figure 5-7, Location of Shallow Subsurface Water Wells.</li> </ul>
		Updated references to DOE Orders and other related key documents.
		<ul> <li>Noted a change in oil and gas activity surveillance frequency.</li> </ul>
		Minor facility description updates.
7	03/08/12	Changed semiannual groundwater monitoring schedule to annual where indicated by HWFP modification.
8	01/25/13	Editorial revision in accordance with MD 1.1.

#### **ACROYNMS AND ABBREVIATIONS**

ANSI American National Standards Institute
ASER Annual Site Environmental Report

ASME American Society of Mechanical Engineers

CFR Code of Federal Regulations

CH contact-handled

DMP Detection Monitoring Program DOE U.S. Department of Energy

EMP Environmental Monitoring Plan

EPA U.S. Environmental Protection Agency

FAS fixed air sampler

FEIS Final Environmental Impact Statement

GMP Groundwater Monitoring Program
HEPA high-efficiency particulate air (filter)
HWDU hazardous waste disposal unit

LO-VOL low-volume LUR land use request

MOU Memorandum of Understanding

NQA Nuclear Quality Assurance NWP Nuclear Waste Partnership LLC

Permit Hazardous Waste Facility Permit

PZ piezometer

QA quality assurance

QAPD Quality Assurance Program Description

QC quality control

RCRA Resource Conservation and Recovery Act

RH remote-handled

SSW shallow subsurface water

SWIC Storm Water Infiltration Control

TDS total dissolved solids TKN total Kjeldahl nitrogen

TRU transuranic

#### OBSOLETE

# Waste Isolation Pilot Plant Environmental Monitoring Plan DOE/WIPP-99-2194, Rev. 8

VOC volatile organic compound

WHB Waste Handling Building WIPP Waste Isolation Pilot Plant

WLMP Water Level Monitoring Program

#### 1.0 INTRODUCTION

Environmental monitoring at the Waste Isolation Project Plant (WIPP) is conducted to:

- Verify and support compliance with applicable federal, state, and local environmental laws, regulations, permits, and orders
- Establish baselines and characterize trends in the physical, chemical, and biological condition of effluent and environmental media
- Identify potential environmental problems and evaluate the need for remedial actions or measures to mitigate the problem
- Detect, characterize, and report unplanned releases
- Evaluate the effectiveness of effluent treatment and control and pollution abatement programs
- Determine compliance with commitments made in environmental impact statements, environmental assessments, documented safety analyses, or other official U.S. Department of Energy (DOE) documents

This Environmental Monitoring Plan (EMP) explains the rationale and design criteria for the Environmental Monitoring Program, extent and frequency of monitoring and measurements, procedures for laboratory analyses, quality assurance (QA) requirements, program implementation procedures, and direction for the preparation and disposition of reports. This EMP describes radiological environmental monitoring, nonradiological environmental monitoring, and land management and surveillance programs during the facility's operational life. It also discusses the WIPP quality assurance/quality control (QA/QC) program as it relates to environmental monitoring. Changes to the environmental monitoring program may be necessary to allow the use of advanced technology and new data collection techniques. This EMP will document changes in the environmental monitoring program.

This EMP is part of an overall program designed to ensure that appropriate capabilities are maintained for monitoring and assessing routine and unplanned releases of radioactive materials in accordance with the requirements of DOE O 458.1, *Radiation Protection of the Public and the Environment*.

This document is prepared for WIPP using concepts contained in guidance documents *Environmental Regulatory Guide for Radiological Effluent Monitoring and Environmental Surveillance* (DOE/EH-0173T; DOE, 1991) and reference DOE Order 5400.1, *General Environmental Protection Program* [archived] (DOE, 1988), DOE Order 458.1, DOE, 2011c), and is a key document in meeting the requirements of DOE Order 436.1, *Departmental Sustainability* (DOE 2011b), to implement conformation to the ISO 14001:2004, Environmental Management System (ISO, 2004).

This EMP provides a description of other environmental conditions at WIPP, including:

- A description of WIPP and its mission
- A description of the local environment
- An overview of the methodology used to assess radiological consequences to the public

Environmental activities at WIPP generally fall into four categories:

(1) collecting environmental samples in various matrices and analyzing them for specific parameters; (2) preparing and publishing documents showing compliance with federal, state, and local regulations; (3) evaluating whether WIPP activities cause adverse environmental impacts; and (4) taking corrective action when an adverse impact on the environment is identified due to any radiological or nonradiological source.

A number of provisions designed to mitigate potential environmental impacts appear, as applicable, in statements of work issued to contractors involved in the operation of the WIPP facility. These provisions are listed below:

- <u>Protection of environmental resources</u>, including avoidance of unnecessary damage to vegetation, wildlife, and soil by controlling traffic, preventing erosion, minimizing disturbance zones, and cleaning up spills
- <u>Protection of air resources</u>, including the control of hydrocarbon emissions by using proper fuels, the suppression of dust by spraying with water, and the monitoring and control of noise
- Protection of water resources, including the use of retention ponds such as the sewage treatment system for controlling suspended materials, solutes, and other pollutants, and use of evaporation pond water for construction
- Preservation and recovery of historical, archaeological, and cultural resources, including the delay of construction activities as necessary to investigate and mitigate impacts to historical or archaeological resources
- <u>Post-construction reclamation</u>, including the removal of temporary construction facilities, access roads, stockpiles, and work areas, as well as the restoration of all damaged landscape features outside the limits of approved work areas

WIPP must also comply with specified permitting and approval requirements of several federal and state regulatory agencies.

#### 2.0 PROJECT DESCRIPTION

The primary purpose of WIPP is to dispose of defense-generated transuranic (TRU) waste, some of which is mixed TRU waste. Mixed TRU wastes are those containing both radioactive and hazardous constituents. TRU waste is radioactive waste that, without regard to source or form, contains alpha-emitting TRU radionuclides having atomic numbers larger than 92 and half-lives longer than 20 years in concentrations greater than 100 nanocuries per gram of waste.

Contact-handled (CH) and remote-handled (RH) TRU waste is being received and disposed of at the WIPP facility. CH waste consists of TRU waste that has a surface dose rate less than 200 millirem per hour and therefore can be handled without additional shielding to protect personnel. RH waste is TRU waste that, due to higher levels of penetrating radiation, must be shielded and/or handled remotely. Waste is classified as RH when the surface dose rate is 200 millirem per hour or greater.

CH and RH wastes are emplaced in rooms and adjacent access drifts that have been excavated from the Salado Formation, a thick sequence of salt beds. The disposal horizon is located at a depth of 655 meters (2,150 feet). When a disposal room will no longer receive waste for emplacement, ventilation barriers are erected. After completion of waste emplacement in a panel, the panel is removed from active ventilation.

When WIPP is decommissioned, specially designed shaft seals and closure systems will be placed in the excavated shafts and in the drifts. Geologic pressures and the plasticity of the salt will result in the excavation's gradual closure due to creep. This closure will encapsulate and isolate waste within the Salado Formation.

#### 3.0 SITE CHARACTERISTICS

#### 3.1 Geography

WIPP is located in Eddy County in southeastern New Mexico (figure 3-1) within the Pecos Valley section of the southern Great Plains physiographic province (Powers et al., 1978). The site is 42 km (26 miles) east of Carlsbad in an area known as Los Medaños (the dunes). Los Medaños is a relatively flat, sparsely inhabited plateau with little surface water. The WIPP site (figure 3-2) consists of 16 sections of federal land in Township 22 South, Range 31 East.

#### 3.2 Geology

Los Medaños soils are sandy and well drained, with a well-developed caliche layer occurring below one meter. There are no integrated natural surface drainage features at the site. Scattered throughout the local area are numerous livestock watering ponds (tanks) and shallow playas which retain water sporadically. These playas are located approximately seven miles southwest of the site. Geologically, the site is located in the

northern portion of the Delaware Basin, one of the western-most sedimentary basins known collectively as the Permian Basin. Figure 3-3 illustrates the local stratigraphy.

#### 3.3 Climate

The climate of the region is semiarid, with generally mild temperatures, low precipitation and humidity, and a high evaporation rate. Winds are mostly from the southeast and moderate. In late winter and spring, there are strong west winds and dust storms.

Precipitation is light and unevenly distributed throughout the year, averaging 13 inches (33 cm) annually. Winter is the season of least precipitation, averaging less than 0.6 in. (1.5 cm) of rainfall per month. Snow averages about 5 in. (13 cm) per year at the site and seldom remains on the ground for more than a day at a time because of the typically above-freezing temperatures in the afternoon. Approximately half the annual precipitation comes from frequent thunderstorms in June through September.

Temperatures are moderate throughout the year, although seasonal changes are distinct. The mean annual temperature in southeastern New Mexico is 63°F (17.2°C). In the winter (December through February), night time lows average near 23°F (-5°C), and average maximum temperatures are in the 50s. In the summer (June through August), the daytime temperature exceeds 90°F (32.2°C) approximately 75 percent of the time (DOE, 2011a).

#### 3.4 Hydrology

The nearest large surface water body (unnamed) is located approximately 13 kilometers (eight miles) west-southwest of the WIPP site in Nash Draw. The Pecos River is located 22.4 kilometers (14 miles) southwest of the WIPP site.

Several water-bearing zones have been studied near WIPP. The most significant are the Culebra Dolomite and Magenta Dolomite members of the Rustler Formation, which consist primarily of fractured dolomite. These dolomite units produce brackish to saline water. Another saline water-bearing zone identified is the Rustler-Salado contact, which contains very little water at the WIPP site. It was exposed during shaft construction and produced only a small amount of brine seepage. Other water-bearing zones that have been evaluated as part of site characterization include the Dewey Lake Formation and the overlying Triassic Dockum Group above the repository, and the Bell Canyon and Castile Formations below the repository.

The Dewey Lake Formation (figure 3-3), which contains limited amounts of fresh water, is composed of alternating thin, even beds of siltstone and mudstone with lenticular interbeds of fine-grained sandstone. Exploratory drilling during site hydrogeologic evaluation did not identify a continuous zone of saturation within the Dewey Lake. The few Dewey Lake wells yielding water for domestic and livestock purposes are believed to be completed in the thin, discontinuous lenticular sands where favorable groundwater recharge occurs (Mercer, 1983).

Shallow subsurface water (SSW) occurs beneath the WIPP site at a depth of less than 100 feet below ground surface at the contact between the lower Santa Rosa Formation and the upper Dewey Lake Formation. This SSW yields generally less than 1 gallon per minute in monitoring wells and piezometers (PZs) and contains high concentrations of total dissolved solids (TDS) and chlorides. The origin of this water is believed to be primarily from anthropogenic sources. The SSW occurs not only under the WIPP site surface facilities but also about a half mile south of the Waste Handling Shaft.

The SSW saturated zone occurs in the uppermost Permo-Triassic Dewey Lake Formation and basal Triassic Santa Rosa Formation. Some wells in the PZ series produced dry cuttings in the uppermost Dewey Lake Formation, indicating that saturation was limited to the Santa Rosa/Dewey Lake formational contact.

#### 3.5 Ecology

The biota of Los Medaños represent a transition between the northern Chihuahuan Desert and the southern Great Plains. These sandy soils form stabilized coppice dunes interspersed with swales.

Shrubs and grasses are the most prominent components of the local flora. The area is composed of combined Havard shin oak (oak shinnery) dune and grassland aspects that include perennial grasses (e.g., gramma, dropseed, 3-awns) and shrubs (e.g., fourwing saltbush). These are typical grassland and shrub land species that dominate the flora of the area.

The area supports an abundant and diverse population of mammals. Black-tailed jackrabbits and desert cottontails are the most observed. Other primary mammals include desert mule deer, desert dwelling rodents, and carnivores such as the coyote, gray fox, badger, and striped skunk.

A large variety of bird species are also found in the region. Densities vary according to food and habitat availability. Scaled quail, mourning dove, loggerhead shrike, pyrrhuloxia, and black-throated sparrows are examples of bird inhabitants. The Harris hawk, Chihuahuan raven, Swainson's hawk, Northern harrier, and American kestrel are also found at the site.

Numerous varieties of amphibians and reptiles also occupy the vicinity. Characteristic reptiles in the region include the western box turtle, side-blotched lizard, western whiptail, bullsnake, and prairie rattlesnake. Representative amphibians are the tiger salamander, green toad, and plain's spadefoot. A brief summary of the ecological baseline surveys appears in Appendix H of the Final Environmental Impact Statement, DOE/EIS-0026 (DOE, 1980).

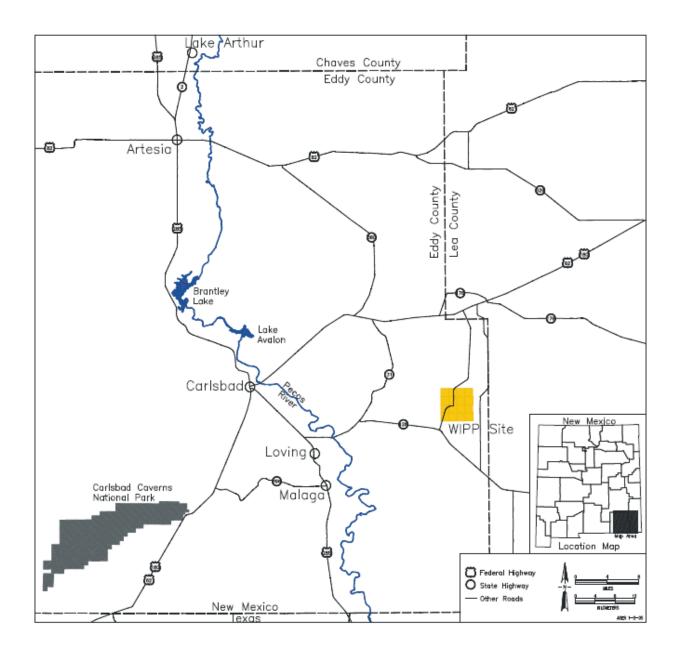


Figure 3-1 – Location of the WIPP Site

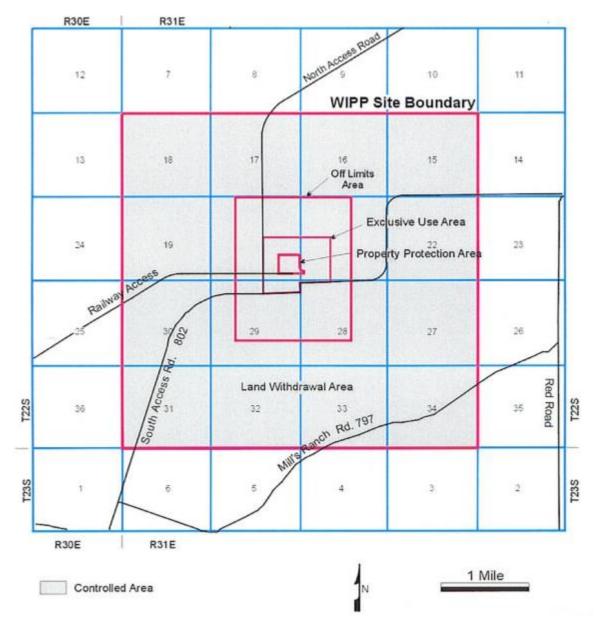


Figure 3-2 – Plat of the WIPP Site

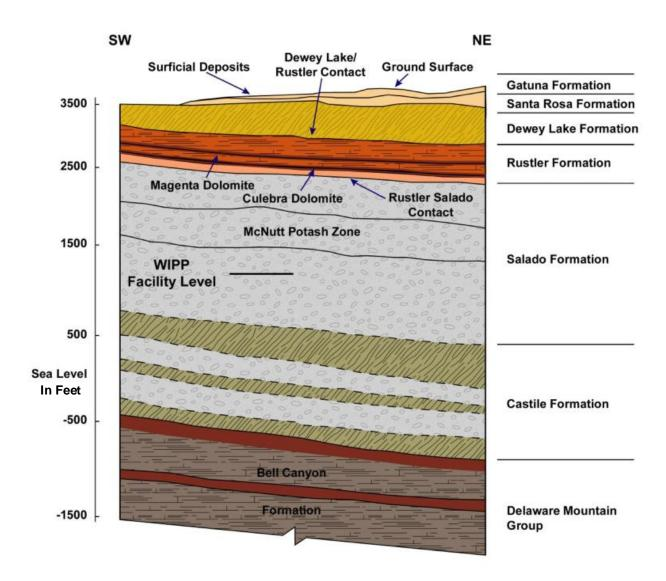


Figure 3-3 – Generalized Stratigraphy of the WIPP Site (Not to Scale)

#### 4.0 DOSE CALCULATIONS

This section discusses dose calculations involving off-site dose assessment. Section 7.6 (Radiation Exposure Control) of the *Waste Isolation Pilot Plant Documented Safety Analysis* (DOE/WIPP- 07-3372, DOE 2011a) states

Normal operations at the WIPP do not involve any expected releases of airborne radioactive materials. Because waste containers are not opened at the WIPP and they must meet 10 CFR Part 835 external contamination limits before shipment, significant contamination is not expected at the WIPP.

WIPP is in compliance with the reporting requirements established by 40 CFR Part 61, Subpart H, "National Emissions Standards for Emissions of Radionuclides Other Than Radon From Department of Energy Facilities," and a memorandum of understanding (MOU) dated May 16, 1995, between the U.S. Environmental Protection Agency (EPA) and the DOE regarding the provisions of the National Emission Standards for Hazardous Air Pollutants for radionuclides.

Emission monitoring and compliance procedures for DOE facilities (40 CFR §61.93[a]) require the use of CAP88-PC (*Clean Air Act Assessment Package*-1988) or AIRDOS-PC computer models, or other approved procedures, to calculate effective dose equivalents to members of the public. Calculations made using the CAP88-PC model indicate that the effective dose equivalent to the maximally exposed individual resulting from normal operations conducted at the WIPP facility is well below the 10 millirem per year limit. This meets the requirements of 40 CFR Part 61, Subpart H, for periodic confirmatory sampling.

#### 5.0 ENVIRONMENTAL MONITORING PROGRAM

Each facility is required to ensure the early identification of, and appropriate response to, potential adverse environmental impacts associated with DOE operations. This must include appropriate preoperational characterization and assessment, and effluent monitoring. The DOE has complied with this requirement by compiling preoperational radiological and nonradiological data to use as a baseline for evaluating operational monitoring results.

An analysis of the historical preoperational data is contained in the following documents:

- Waste Isolation Pilot Plant RCRA Background Groundwater Quality Baseline Report (DOE/WIPP-98-2285; DOE, 1998)
- Addendum 1, Waste Isolation Pilot Plant RCRA Background Groundwater
   Quality Baseline Update Report (IT Corporation, 2000)
- Statistical Summary of the Radiological Baseline for the WIPP (DOE/WIPP-92-037; DOE, 1992a)

- Summary of the Salt Impact Studies at the WIPP, 1984 to 1990 (DOE/WIPP-92-038; DOE, 1992b)
- A Study of Disturbed Land Reclamation Techniques for the WIPP (DOE/WIPP-92-039; DOE, 1992c)
- Background Water Quality Characterization Report for the WIPP (DOE/WIPP-92-013; DOE, 1992d)

The environmental sampling programs used to establish the preoperational baseline were originally defined in chapter 5 of the *Operational Environmental Monitoring Plan for the Waste Isolation Pilot Plant* (DOE, 1989). The plan evolved into this WIPP EMP. This EMP describes the current environmental monitoring efforts at WIPP during the operational (disposal) phase. Environmental monitoring data are summarized and published in the *Annual Site Environmental Report* (ASER) (DOE, 2011d).

#### 5.1 Guidelines

Presidential Executive Order 12088, *Federal Compliance with Pollution Control Standards*, further requires the heads of executive agencies to ensure that federal facilities and activities comply with applicable pollution control standards and to take actions necessary for the prevention, control, and abatement of environmental pollution.

It is the policy of the DOE to conduct effluent monitoring and environmental surveillance programs that are appropriate for determining adequate protection of the public and the environment during DOE operations and to ensure that operations comply with DOE and other applicable federal, state, and local radiation standards and requirements. It is the DOE objective that DOE operations properly and accurately measure radionuclides in effluent streams and in the ambient environmental media.

A Guide for Environmental Radiological Surveillance at DOE Installations (Corley et al., 1981) states that the factors that should be considered in determining the relative level of environmental surveillance required at a facility include the following:

- Potential hazard of the materials released, considering both expected quantities and relative radiotoxicities
- Extent to which facility operations are routine and unchanging
- Need for supplementing and complementing effluent monitoring
- Size and distribution of the exposed population
- Cost-effectiveness of increments to the environmental surveillance program

 Availability of measurement techniques that will provide sufficiently sensitive comparisons with applicable standard and background measurements

Use of the above guidance, and results of the risk analysis in the safety analyses for WIPP; indicate that operational dose estimates for WIPP are significantly below dose criteria. The WIPP EMP encompasses a comprehensive set of parameters that detect environmental impacts. Also, the EMP scope and intensity may be adjusted in response to changing facility processes, environmental parameters, and program results.

Parameters measured relate to environmental radiation analysis of particulates in air; surface water and groundwater; sediments, soils, and biota; the status of the local biological community; and groundwater quality measurements. Nonradiological portions of the program focus on the immediate area surrounding the site, whereas radiological surveillance generally covers a broader geographical area including nearby ranches, villages, and cities. Environmental monitoring will continue at the site during project operations and through decommissioning and beyond.

The goal of the environmental monitoring program is to determine if the local ecosystem has been impacted during the predisposal and disposal phases of WIPP and, if so, to evaluate the severity, geographic extent, and environmental significance. Tables 5-1 and 5-2 summarize the EMP sampling media, frequency, analytical array, and number of sampling stations. Environmental and ecological sampling during operations will be adjusted, as appropriate, to fit the needs of the project.

The geographic scope of radiological sampling is based on projections of potential release pathways for the types of radionuclides in WIPP wastes. Also, the surrounding population centers are monitored, even though release scenarios involving radiation doses to residents of those population centers are improbable.

Sampling and related activities are conducted in accordance with the procedures and instructions described in WIPP procedures. Standard sampling practices and techniques are used (see section 6.0, Data Analysis).

QA/QC has been established within the framework of WP 13-1, *Nuclear Waste Partnership LLC Quality Assurance Program Description (QAPD)*, and is described in section 7.0 of this EMP. When WIPP data are received, they are evaluated and presented in the ASER.

#### 5.2 Radiological Environmental Monitoring

The operational environmental surveillance program will continue, with some modifications of the preoperational program and parameters monitored during the radiological baseline program and ecological monitoring program, during the disposal phase. Each sampling subprogram of the EMP is described below.

#### 5.2.1 Airborne Effluent Monitoring

The WIPP facility has three effluent air monitoring stations, known as Stations A, B, and C. Station A samples unfiltered exhaust air from the underground repository to the surface atmosphere. Station B samples HEPA-filtered exhaust air from the underground repository to the surface atmosphere when in Filtration Mode of operation. Station C samples HEPA-filtered exhaust air from the Waste Handling Building (WHB) to the surface atmosphere. The WIPP facility uses skid-mounted fixed air samplers (FAS) at each effluent monitoring station to collect representative samples of airborne particulates. Sample filters are collected at the Station A FAS on a daily basis. Station B filters are collected weekly and at the end of each underground effluent filtration event, and as needed. Station C FAS filters are collected weekly, and as needed. Filters from all three monitoring stations are typically analyzed for gross alpha and beta activity. The sample filters are then composited and submitted to the WIPP Laboratories for isotopic analysis. The list of analytes for the WIPP Effluent Monitoring Program is <sup>137</sup>Cs, <sup>233/234</sup>U, <sup>238</sup>Ú, <sup>90</sup>Sr, <sup>238</sup>Pu, <sup>239/240</sup>Pu, and <sup>241</sup>Am. Generally, Station A samples are composited monthly, and Station B and C samples are composited quarterly. The results are reported annually in the ASER.

#### 5.2.2 Airborne Particulate Sampling

The atmospheric pathway has been established as the most credible exposure pathway to the public from WIPP. Therefore, airborne particulate sampling for alpha-emitting radionuclides is emphasized in the EMP. Air sampling results are used to trend environmental radiological levels and determine if there has been a deviation from established background radiological levels.

To determine the number of air sampling stations and their placement, demographic and meteorologic data for the site were examined to determine the distance to local population centers, their population, and the wind frequency distribution and weighing factors, which are scaled to equal the desired number of sampling locations. Locations were selected to avoid areas where large-particle (nonrespirable) fugitive dusts can dominate the sample.

Low-volume air samplers (LO-VOLs) operate at an average of two standard cubic feet per minute (0.056 cubic meters/minute) with a maximum of  $\pm$  0.2 scfm deviation. The sample inlet probes are positioned in accordance with siting criteria contained in regulations and standards in effect at the time.

The current LO-VOL sampling array (figure 5-1) consists of seven sampling stations, the locations of which provide as much continuity as possible between baseline and operational data. LO-VOL samplers are at Carlsbad, Smith Ranch, Mills Ranch, WIPP South, WIPP East, WIPP Far Field, and the Southeast Control sites. The Southeast Control site is located approximately 12 miles southeast of WIPP. This air sampling location is in the predominant upwind direction of WIPP. One sampler is moved every calendar quarter to a different sampling location as a quality control measure. Exclusive

of the Carlsbad location, vegetation and soil sampling are also performed at these locations as described in sections 5.2.5 and 5.2.6, respectively.

Airborne particulate sampling is performed in accordance with WP 02-EM1012, Airborne Particulate Sampling, and includes steps for exchanging LO-VOL filters, desiccation, weighing and transmittal to a laboratory for determining gross alpha and beta activity on a gas flow proportional counter. Quarterly composites of filters from each location undergo specific radionuclides analysis as indicated in table 5-2.

#### 5.2.3 Sewage Treatment System and H-19 Evaporation Pond Sampling

The WIPP sewage treatment system consists of two parallel trains each consisting of one settling pond and one polishing pond. Both polishing ponds discharge into one common evaporation pond (Evaporation Pond A). Evaporation Pond A discharges to either Evaporation Pond B and/or Evaporation Pond C. The sewage treatment facility is operated in accordance with a discharge permit (DP-831) issued by the New Mexico Environment Department. DP-831 outlines operating, monitoring and closure requirements.

As specified in DP-831 and described in WP 02-EM1001, Sewage Lagoon and Infiltration Controls Sampling, water samples from the influent from the settling pond and each of the two final evaporation ponds (B and C - provided there is water in both) are collected periodically as indicated in table 5-1. Samples from these locations are analyzed as indicated in table 5-2.

The H-19 Evaporation Pond is a single, synthetically lined evaporation pond used for the disposal of nonhazardous waste water collected from sources such as purged groundwater during Detection Monitoring Program (DMP) well sampling, water collected from the exhaust shaft ventilation system, and other sources at the WIPP site. The operation, maintenance, monitoring, and closure of the evaporation pond is described in the discharge permit. The H-19 Evaporation Pond is sampled periodically as indicated in table 5-1. Samples from this location are analyzed as indicated in table 5-2.

#### 5.2.4 Effluent Monitoring - Liquid Releases

DOE Order 458.1 sets dose limits and requires monitoring of liquid effluent streams. The *Environmental Regulatory Guide for Radiological Effluent Monitoring and Environmental Surveillance* (DOE, 1991) sets the standard for meeting the requirements of DOE Order 458.1 (formerly DOE Order 5400.5). Liquid effluent monitoring is necessary to quantify radionuclides released to the environment and to alert operators of process inconsistencies and malfunctions of emission controls.

There is a sump in the WHB that collects liquids from throughout the WHB. Should there ever be liquid accumulation in the sump, the water in the sump may be sampled and analyzed for specific radionuclides as shown in table 5-2. The liquid effluent would then be characterized and disposed of in accordance with applicable regulations.

#### 5.2.5 Biotic Sampling

Biotic sampling (exclusive of vegetation) is performed under a collector's permit issued by New Mexico Game and Fish in accordance with WP 02-EM1011, *Biotic Sampling*. Collection and analysis of biotic samples (e.g., quail, rabbits, beef/deer, javelina, and fish) accomplishes the following:

- Evaluates the potential radiation doses received by way of human consumption
- Predicts the possible contaminant concentrations in available biota
- Monitors trends in environmental contamination and possible long-term accumulation of radionuclides

Vegetation sampling is performed in accordance with WP 02-EM1019, *Vegetation Sampling*. Vegetation samples are collected from the locations indicated in figure 5-2 which is also applicable for soil sampling.

DOE/EH-0173T (DOE, 1991) indicates that game birds and mammals hunted locally should be sampled during the hunting season near (within 25 km) the site. Quail are collected annually near the WIPP site using baited traps. Beef, deer, rabbits, and javelina (collared peccary) samples are collected on an as-available basis, primarily through animal/vehicle collisions on the roads in the WIPP vicinity. A composite sample of muscle tissue from the animal is collected. Samples are analyzed as shown in table 5-2.

Catfish are collected annually from the Pecos River near Carlsbad; from Brantley Lake, a manmade reservoir, which is located on the Pecos River reach between Artesia and Carlsbad, and from Pierce Canyon (Pecos River near Malaga). The samples are identified by location and then analyzed for the specific radionuclides indicated in table 5-2.

Sufficient biotic material is collected for each sample or composite to meet analytical laboratory measurement requirements.

#### 5.2.6 Soil Sampling

Soil samples are collected annually from the six locations shown in figure 5-2. Sampling sites are co-located at six of the air particulate sampling locations, and the vegetation sampling sites, as recommended in HASL-300, *Environmental Measurement Laboratory Procedures Manual* (DOE, 1997) and DOE/EH-0173T (DOE, 1991). The frequency of sampling also follows the guidance contained in DOE/EH-0173T for obtaining long-term accumulation trends. Samples are currently being collected per WP 02-EM1009, *Soil Sampling*, at depths of 0–2, 2–5, and 5–10 cm. The soil samples are analyzed as indicated in table 5-2.

#### 5.2.7 Surface Water Sampling

Surface water collection is performed in accordance with WP 02-EM1017, *Surface Water and Sediment Sampling*. Surface water samples are collected annually when water is available (see table 5-1), from up to 14 locations, in the WIPP vicinity as shown in figure 5-3. Surface water is absent within the WIPP Land Withdrawal Area. The sampling locations selected represent the major bodies of surface water in the WIPP vicinity and provide time-series data concerning the surface water pathway. On the Pecos River there are four locations: the upper Pecos near Artesia, Brantley Lake, Lake Carlsbad, and Pierce Canyon. Eight dirt tanks (earthen catchment basins) are used by area ranches to collect precipitation runoff water for livestock. These tanks are Tut, Noya, Red, Indian, Lost, Bottom of the Hill, Poker Trap, and Hill. Analyses are performed as specified in table 5-2.

Drinking water is sampled as "surface water" at the pump house from the WIPP water supply system once per year. This is the facility which receives/stores the fresh water that is supplied to the site. This water is sampled annually and analyzed for the constituents listed in table 5-2.

#### 5.2.8 Sediment Sampling

Sediment sampling is performed in accordance with WP 02-EM1017. Sediment samples are collected annually from near the WIPP site (figure 5-6) and analyzed for specific radionuclides noted in table 5-2. The sediment sample locations are co-located with the off-site surface water sample locations. The analytical results for the sediment sample analysis are reported annually in the ASER (DOE, 2011d).

#### 5.2.9 Groundwater Sampling

Groundwater, which may potentially be affected by DOE operations, must be monitored to detect and document the effects of such operations on groundwater quality and quantity, and to show compliance with applicable federal and state laws and regulations. The groundwater monitoring programs (GMPs) are conducted on-site and near DOE facilities to:

- Obtain data to determine baseline conditions of groundwater quality and quantity
- Demonstrate compliance with and implementation of applicable regulations and DOE orders
- Provide data for the early detection of groundwater contamination
- Identify existing and potential groundwater contamination sources and maintain surveillance of these sources

 Provide data upon which decisions can be made concerning land disposal practices and the management of groundwater resources

Though listed under the radiological program, the GMP also supports the DMP as mandated by 20.4.1 New Mexico Administrative Code and the EPA Compliance Certification Application as mandated by 40 CFR Part 194, "Criteria for the Certification and Recertification of the Waste Isolation Pilot Plant's Compliance with the 40 CFR Part 191 Disposal Regulations." These requirements dictate a broader set of nonradiological parameters for measurement. The GMP includes two subprograms, the Water Level Monitoring Program (WLMP) and the DMP.

The WLMP involves collecting monthly water level measurements from available wells (figure 5-4) near WIPP. Groundwater surface elevations are monitored on a monthly basis to supplement the area water-level database and to help define regional changes in groundwater flow directions and gradients. These data are reported in semi-annual and annual groundwater reports and in the ASER. Groundwater level measurement is performed in accordance with WP 02-EM1014, *Groundwater Level Measurement*. Collection of groundwater-level data assists the DOE in meeting performance assessment, regulatory compliance, and permitting requirements.

The DMP groundwater samples are collected from the wells noted on figure 5-5. Both serial and final samples are collected. Serial samples are taken at regular intervals and analyzed in the mobile field laboratory for various physical and chemical parameters, called field indicator parameters. The serial sample data are used to determine whether the sample is representative of undisturbed groundwater as a direct function of the volume of water being purged from the well. As required by the WIPP Hazardous Waste Facility Permit (Permit), the wells will be purged no more than three well bore volumes or until field parameters have stabilized, whichever occurs first, before final samples are collected. The final samples are sent to analytical laboratories for analysis of chemical and physical parameters. Samples are sent to WIPP Laboratories for analysis of specific radionuclides. The protocols for the collection and analysis of final and serial samples are contained in WP 02-EM1010, *Field Parameter Measurements and Final Sample Collection*.

DMP sampling is performed annually in six wells at WIPP. WQSP-1 through WQSP-6 are completed in the Culebra Dolomite Member of the Rustler Formation. The wells are constructed to EPA standards, modified to accommodate the low-water production rates, and to meet the DMP standards under the Permit. The analytical results for samples collected from the DMP wells are reported in the Annual Groundwater Report and in the ASER.

#### 5.3 Nonradiological Environmental Monitoring

Nonradiological environmental monitoring activities at WIPP consist of a comprehensive set of sampling programs designed to detect and quantify impacts of construction and operational activities. The requirements and objectives of both preoperational and operational nonradiological environmental monitoring are described in the *Final Environmental Impact Statement, Waste Isolation Pilot Plant* (DOE, 1980). The ecological monitoring program focuses on nonradiological effects, which are ongoing.

Section 2.5 of Appendix J of the WIPP Final Environmental Impact Statement (FEIS) states:

The operational ecological monitoring program, building on the foundation established through preoperational ecological monitoring, will document the ecological effects of construction and operation . . . and will focus primarily on indicator organisms and selected abiotic parameters.

Primary guidance for ecological monitoring was derived from the WIPP FEIS and the American Institute of Biological Scientists evaluation of the WIPP biology program. Table 5-2 lists analytical parameters that will be monitored for evidence of possible site impacts. Results of these studies are published in the ASER.

#### 5.3.1 Meteorological Monitoring

DOE/EH-0173T (DOE, 1991) provides guidance on how each DOE site is to establish a meteorological monitoring program appropriate for the activities at the site and for the local topography and demography. Meteorological parameters are monitored and recorded to supplement characterization of the local environment and facilitate the interpretation of data from other environmental monitoring activities at WIPP. The WIPP meteorological program is performed in accordance with the *WIPP Meteorological Program* (WP 02-EM.01), which was written in accordance with the guidance contained in Meteorological Monitoring Guidance for Regulatory Modeling Applications (EPA, 2000).

The meteorological monitoring station is a 50-meter tower located northeast of the WIPP Property Protection Area. Temperature, wind speed, and wind direction are monitored at 2, 10, and 50 meters (7, 33, and 165 feet, respectively); barometric pressure, humidity, solar radiation, and precipitation are also monitored at this location. Measurements are recorded at the Central Monitoring System, which tracks numerous real-time parameters on a centralized computer system.

#### 5.3.2 VOC, Hydrogen, and Methane Monitoring

A repository volatile organic compound (VOC) monitoring program was implemented as specified in the Permit after approval by NMED on October 27, 1999. The monitoring program's objective is to confirm that the running annual average concentration of target VOCs in the air emissions from the Underground Hazardous Waste Disposal Units (HWDUs) do not exceed the specified Permit regulatory limits. An Underground HWDU is a single excavated panel consisting of seven rooms and two access drifts designated for disposal of TRU waste. The target compounds selected for monitoring together represent approximately 99 percent of the total human health risk due to air emissions.

The repository VOC monitoring program measures VOC concentrations in the ambient air to determine releases from open and closed panels located at WIPP. Ambient air samples are collected at two locations in the WIPP underground. The upstream location (Station VOC-B) is used to monitor VOC concentrations attributable to background sources of VOCs. The downstream location (Station VOC-A) is used to monitor the upstream sources of VOCs and VOC releases from the panels. Air monitoring analytical results from both Station VOC-A and Station VOC-B are normalized to the typical operating conditions. The normalized differences between the two locations represent the Underground HWDU VOC emission concentration.

In October 2006, a disposal room VOC monitoring program was added to the Permit that required monitoring of VOCs in an Underground HWDU in which waste has been emplaced. The disposal room VOC monitoring program was implemented to confirm that the concentration of VOCs in the air of closed and active rooms of an open/active panel do not exceed the specified Permit regulatory limits. Excluding room 1, sample heads are installed in the intake and exhaust drift of the disposal rooms of an Underground HWDU. Only one sample head is installed in room 1, in the exhaust drift. Monitoring of a closed room of an active panel occurs at both the inlet (intake) and exhaust location. Monitoring of a disposal room receiving waste for emplacement occurs only at the exhaust location. Excluding room 1 intake, disposal room VOC monitoring of closed and active rooms of an active panel is performed until commencement of panel closure activities. Ongoing disposal room VOC monitoring of room 1 will continue unless an explosion-isolation wall is installed.

In March 2008, a requirement for monitoring hydrogen and methane in a "filled panel," unless an explosion-isolation wall is installed, was added to the Permit. A "filled panel" is an Underground HWDU that will no longer receive waste for emplacement. The existing disposal room VOC monitoring lines are utilized for sample collection in the closed rooms of a filled panel. In addition to the existing closed room locations, sampling lines are installed in the intake of room 1 and on each side of the exhaust and intake bulkheads. In all, a panel that requires monitoring has 18 hydrogen and methane monitoring locations. Any loss of a sample line is reported and evaluated. Lines are replaced when permissible.

Hydrogen, methane, and VOC sampling is performed using sampling concepts found in EPA Compendium Method TO-15, *Determination of Volatile Organic Compounds* (VOCs) in Air Collected in Specially-Prepared Canisters and Analyzed by Gas Chromatography/Mass Spectrometry (GC/MS) (EPA, 1999). Analysis of the samples is performed at a contract laboratory using standard operating procedures that may be based on the concepts found in TO-15, the draft EPA Contract Laboratory Program Volatile Organics Analysis of Ambient air in Canisters (EPA, 1994), EPA Method SW-846 8260B (EPA, 1996), or ASTM International D-1946 (ASTM, 2006).

#### 5.3.3 Groundwater Surveillance

The WIPP groundwater DMP was described in section 5.2.9. Table 5-2 indicates the nonradiological groundwater parameters monitored using standard wet chemistry analytical methods. These methods are used to analyze for standard indicator parameters such as chlorides, magnesium, and calcium. In addition to the indicator parameters, data are also gathered for constituents listed in Part 5 of the Permit. Constituents listed in Part 5 include metals, VOCs, and semivolatile organic compounds.

#### 5.3.4 WIPP Shallow Subsurface Water Monitoring

The objective of the WIPP SSW program is to establish, by means of water level monitoring and water sampling and analysis, accurate and representative data in support of DP-831. This program documents the SSW quality through time to determine the effectiveness of source control measures. Water levels are taken from the wells in figure 5-7, and samples are taken from ten of these wells. Water levels from the SSW program wells are taken quarterly and water samples are obtained semiannually.

General chemistry of the SSW is monitored for parameters expressed in the DP-831 permit, using standard wet chemistry analytical methods. Analysis is performed for the parameters in table 5-2. Additionally, field indicator parameters are temperature, specific conductivity, and pH.

#### 5.3.5 Surface Water Monitoring

Infiltration controls have been constructed in accordance with DP-831 to minimize the infiltration of storm water runoff. These include Storm Water Infiltration Control (SWIC) Pond A, Pond 1, Pond 2, two Salt Storage Extension Basins (I and II), the Salt Pile Evaporation Pond and berms and ditches associated with these retention ponds. As specified in DP-831 and WP 02-EM1001, water samples are collected once per year after a storm event from the Salt Pile Evaporation Pond, a Salt Storage Extension Basin, SWIC Pond A, Pond 1, and Pond 2. Samples are analyzed as shown in table 5-2.

#### 5.4 Land Management

Parties who desire to conduct activities that affect lands under the jurisdiction of the DOE outside the Property Protection Area are required to prepare a land use request (LUR). A LUR consists of a narrative description of the project, a completed environmental review, and a map depicting the location of the proposed activity. The LUR is used to determine if applicable regulatory requirements have been met before the approval of a proposed project. An LUR is submitted to the land use coordinator by any organization desiring to complete any construction, rights-of-way, pipeline easements, or similar actions within the WIPP site boundary and on lands used in the operation of WIPP, under the jurisdiction of the DOE (DOE, 2010).

#### 5.5 Oil and Gas Surveillance

Surveillance of oil and gas activities within one mile of the WIPP boundary is conducted in accordance with the U.S. Bureau of Land Management/DOE MOU. Oil and gas activities within the defined land sectors are monitored periodically to identify new activities associated with oil and gas exploration/production, including:

- Survey staking
- Geophysical exploration
- Pipeline construction
- Drilling
- Wellhead work-overs
- Changes in well status
- Anomalous occurrences (e.g., leaks, spills, accidents, etc.)

Data from this activity are used to update drilling parameters that are used as part of the WIPP performance assessment dataset. In addition, observations of drilling activities adjacent to the WIPP site boundary are used to determine that no driller intrudes into the Land Withdrawal Area.

Activities that implement the Land Management MOU elements are described in *EM&H* Field Work and Implementation of the Land Use Request, WP 02-EM1024.

**Table 5-1 - Environmental Monitoring Sampling** 

	Table 5-1 - Environmental N		pling
Program	Type of Sample	Number of Sampling Locations <sup>1</sup>	Sampling Frequency
Radiological	Airborne effluent	3	Periodic/confirmatory
	Airborne particulate	7	Weekly
	Sewage treatment system (DP-831) <sup>2</sup>	3	Semiannual
	H-19 (DP-831) <sup>2</sup>	1	Semiannual
	Liquid effluent	1 (WHB sump)	If needed
	Biotic		
	<ul> <li>Quail</li> <li>Rabbits</li> <li>Beef/Deer</li> <li>Javelina (Collared Peccary)</li> <li>Fish</li> <li>Vegetation</li> </ul>	WIPP vicinity WIPP vicinity WIPP vicinity WIPP vicinity 3 6	As available As available As available As available As available As available
	Soil	6	Annual
	Surface water, H-19, sewage treatment facility, Ponds 1A and 2A	Maximum of 14 (17 including on-site facilities)	Annual (surface water, when available)
	Sediment	Maximum of 12	Annual
	Groundwater	6	Annual
Nonradiological	Meteorology	1	Continuous
	Volatile organic compounds (VOCs)		
	<ul> <li>VOCs - Repository</li> <li>VOCs - Disposal Room</li> <li>VOCs - Ongoing disposal Room (i.e., Room 1e of specific filled panels)</li> </ul>	# of active panel disposal rooms # of applicable filled panels	Semiweekly Bi-weekly  Monthly (collected concurrently with
		illou pariolo	hydrogen/methane)
	Hydrogen/Methane	Maximum of 18 per applicable filled panel	Monthly
	Groundwater	6	Annual
	Shallow subsurface water	Maximum of 12	Semiannual
	Storm Water Infiltration Control retention ponds(DP-831)	5	After a major storm event or annually, whichever is more frequent
	Sewage Lagoons and H-19 (DP-831)	4	Semiannual

<sup>&</sup>lt;sup>1</sup>The number of certain types of samples taken can be driven by site conditions. For example, during dry periods there may be no surface water or sediment to sample at certain locations. Likewise, the number of samples for biota will also vary. For example, the number of rabbits available as samples of opportunity will vary as will fishing conditions that are affected by weather and algae levels in the water.

<sup>&</sup>lt;sup>2</sup>Includes a nonradiological program component.

Table 5-2 - EMP Analytical Array					
Type of Sample	Analysis				
Effluent - Liquid Release	(1) Specific radionuclides				
<ul> <li>DP-831</li> <li>Sewage Lagoon Ponds B and C</li> <li>Sewage Lagoon Influent</li> <li>Infiltration Controls</li> <li>H-19</li> </ul>	<ul> <li>SO<sub>4</sub>, CI, TDS</li> <li>TKN, NO<sub>3</sub>, SO<sub>4</sub>, CI, TDS</li> <li>SO<sub>4</sub>, CI, TDS</li> <li>SO<sub>4</sub>, CI, TDS</li> </ul>				
Airborne effluent	(1) Specific radionuclides				
Airborne particulate	(1) Specific radionuclides, gross alpha, gross beta, and total suspended particulate. Gross alpha and beta weekly; specific radionuclides on quarterly basis.				
Biotic (vegetation, rabbits, beef/deer, fish and quail)	(1) Specific radionuclides				
Soil	(1) Specific radionuclides				
Surface water	(1) Specific radionuclides				
Sediment	(1) Specific radionuclides				
Meteorology	Temperature, wind speed, wind direction, precipitation, relative humidity, barometric pressure, and solar radiation				
VOC and Hydrogen/Methane Monitoring Program	Permit required target VOCs, tentatively identified VOCs, and other VOCs as requested; hydrogen, methane				
Groundwater	<ul> <li>(1) Specific radionuclides,</li> <li>(2) Indicator parameters and hazardous constituents</li> <li>( (3) 40 CFR Part 264, specific target compounds of Appendix IX for analysis in groundwater samples</li> </ul>				
Shallow subsurface water	CI, SO <sub>4</sub> , TDS (TKN and NO <sub>3</sub> at WQSP-6A only)				
Surface water (DP-831)	CI, SO <sub>4</sub> , NO <sub>3</sub> , TDS				

<sup>(1)</sup> Specific radionuclides: <sup>241</sup>Am, <sup>60</sup>Co, <sup>137</sup>Cs, <sup>40</sup>K, <sup>238</sup>Pu, <sup>239/240</sup>Pu, <sup>90</sup>Sr, <sup>234</sup>U, <sup>235</sup>U, <sup>238</sup>U, gross alpha, and gross beta.

(NOTE: Gross alpha and gross beta are only analyzed in the air samples.)

- (2) Permit Part 5, condition 5.4
- (3) Title 40 CFR Part 264, "Standards for Owners and Operators of Hazardous Waste Treatment, Storage, and Disposal Facilities" specific target compounds of Appendix IX for analysis in groundwater samples

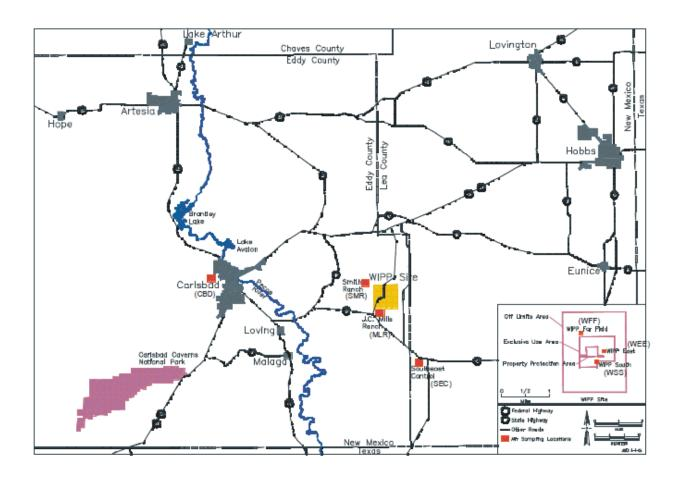


Figure 5-1 – Air Sampling Sites

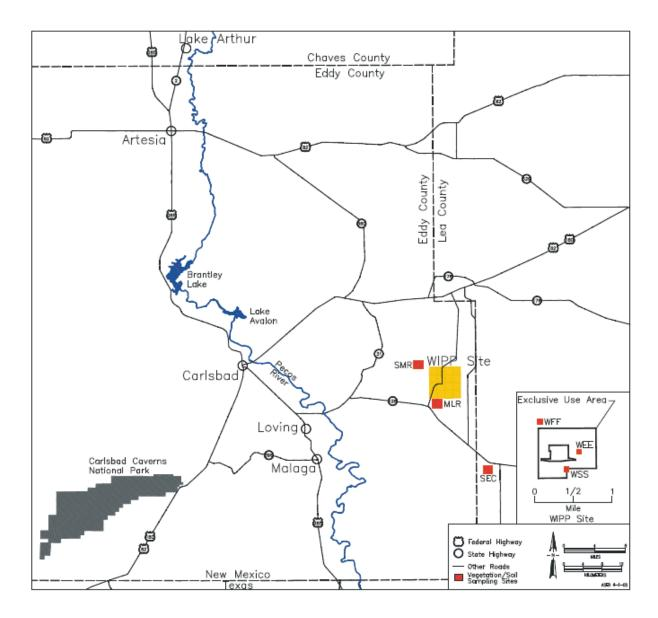


Figure 5-2 - Vegetation/Soil Sampling Sites

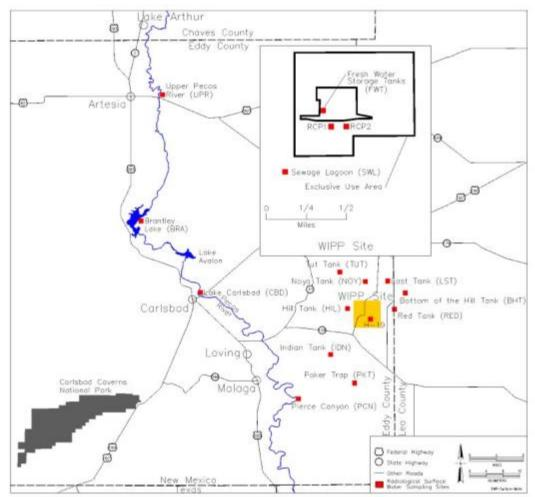


Figure 5-3 - Surface Water Sampling Sites

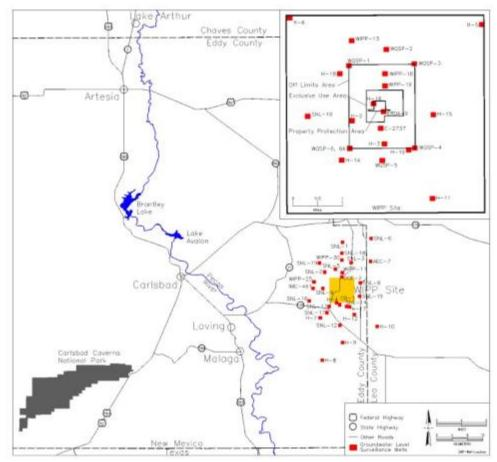


Figure 5-4 - Groundwater Level Surveillance Wells

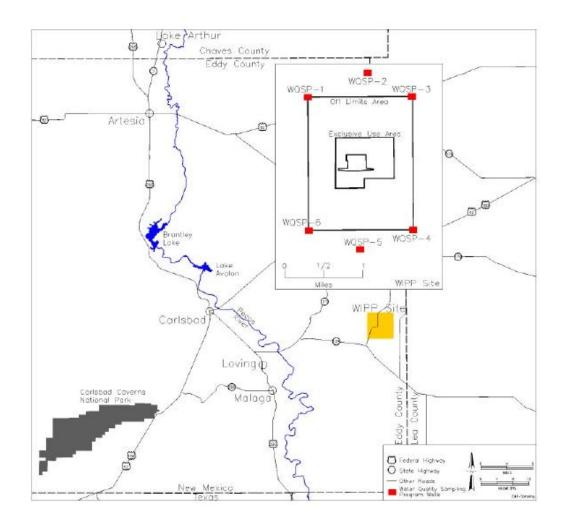


Figure 5-5 – Groundwater Sampling Locations

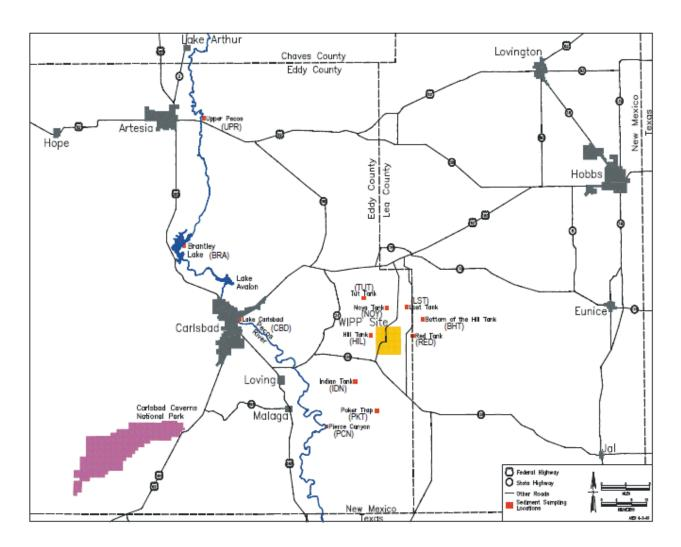


Figure 5-6 – Sediment Sampling Sites

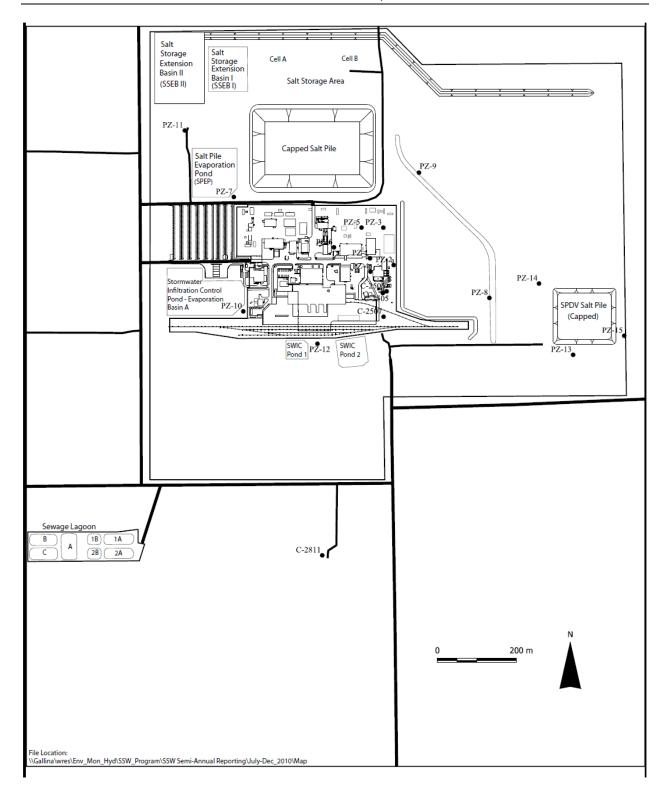


Figure 5-7 – Location of Shallow Subsurface (SSW) Water Wells (Piezometers PZ-01 through 15, C-2811, C-2505, C-2506, C-2507)

#### 6.0 DATA ANALYSIS

As needed, statistical methods may be used to analyze data collected in some of the environmental monitoring subprograms. This section describes general statistical methods that can be used for analyzing the data. The goal of statistical data analysis is to provide an objective and reliable means for comparing measurements to the objectives of the data collection program, typically to determine whether the data indicate compliance with limits.

The data results of the sample media may be graphed by analyte to evaluate analytical consistency presented in a time trend plot. Should a discrepancy be noted during this review, an in-depth evaluation can be performed to identify the source of the deviation (i.e., statistical outlier or analytical technique). This is particularly useful with the DMP results.

Data analysis is required for each parameter before a statistically valid interpretation can be achieved. Five general levels of data analysis are described here. Data analysis at each of these levels is considered for each parameter. The levels are:

- (1) Determination of accuracy for each point measurement by quantification and control of precision and bias
- (2) Evaluation of the effects of correlation on the expected value of the point measurement due to location and time of sampling
- (3) Identification of the appropriate model of variability (i.e., a probability density distribution) for each point measurement and the calculation of descriptive statistics based on the chosen model
- (4) Treatment of data anomalies
- (5) Interpretation of data through statistically valid comparisons (tests) and trend analysis

Each of these levels of data analysis is described below. Program requirements for data analysis are covered in more detail in subprogram plans and procedures.

# 6.1 Accuracy

Accuracy is the closeness of a measurement to its actual, or true, value. Since the true value cannot be determined independently, accuracy cannot be absolutely determined. However, accuracy is controlled by two basic elements: bias (consistent over- or under-estimation of the true value) and precision (concentration of repeated measurements around a central [expected] value). Accuracy is maximized when bias is minimized and precision is maximized.

To some extent, precision and bias are controlled by strict adherence to sample collection, handling, and measurement protocols. Environmental monitoring plans and procedures specify the protocols for those functions performed at WIPP.

The remaining element of precision and bias is quantitatively estimated through periodic performance of the following measurements:

- Measurement of field duplicate samples
- Repeated measurement of the same sample (laboratory duplicate)
- Measurement of blank samples
- Measurement of standard spiked samples (samples of an equivalent medium containing a known amount of the target species)

The measurement of duplicate samples is used for assessing precision incurred through the entire process of sample collection, handling, and measurement. Repeated measurements are used to determine the amount of imprecision attributable to measurement. Blanks are analyzed to monitor purity of reagents and any other cross-contamination attributing bias to the sample results during collection of samples and laboratory analysis. Contract laboratories performing WIPP sample analyses may be required to participate in performance evaluation programs and pass the specific criteria set forth for measuring precision and accuracy.

The methods for satisfying these requirements will depend upon the sampling and measurement characteristics of each parameter. Generally, these specifications will be followed:

- One field duplicate sample is collected for each ten samples collected
- One repeated measurement is made for each discrete set of samples analyzed, or for each tenth sample analyzed, whichever is more frequent
- One blank sample is analyzed for each discrete set of samples analyzed (for radioactivity counts, the background count is not considered a blank)
- Spiked samples are measured

Variations from these specifications may be required due to peculiarities of the individual parameters and are stated in the analysis for that parameter.

# 6.2 Temporal and Spatial Analysis

Environmental parameters vary with space and time. The effect of one or both of these two factors on the expected value of a point measurement is statistically evaluated through spatial analysis and time series analysis; however, these methods often require extensive sampling efforts that are in excess of the practical requirements of the WIPP program. The application of these methods to a particular parameter must, therefore, be limited by consideration of its significance in the final interpretation of the data.

In particular, spatial analysis has limited use in this program, although the effect of spatial correlation on the interpretation of the data is considered for each parameter. Spatial variability is accounted for by the use of predetermined key sampling locations. Data analysis is performed on a location-specific basis, or data from different locations are combined only when the data are considered to be statistically homogeneous.

Time series analysis plays a more important role in data analysis for the EMP. Parameters may be reported as time series, either in tabular form or plots. For key time series parameters, these plots are in the form of control charts on which control limits will be identified based on the preoperational database, fixed standards, control location databases, or other standards for comparison.

## 6.3 Distributions and Descriptive Statistics

Descriptive statistics may be calculated for homogeneous data sets. These would include a central value and a standard deviation. The central value is the mean of the data. The standard deviation is calculated and used as a basis for the reported range in variation. Typically, ± 2 standard deviations from the mean are plotted on the graphs.

#### 6.4 Data Anomalies

Historical data and/or trend charts are maintained on parameters and constituents for which analysis is performed in the DMP. The historical databases with established control limits at the 95 percent confidence level (or ± 2 standard deviations from the mean) are used in identifying an outlier. The 95 percent confidence level means that 5 percent, or one out of 20, normal results are expected to fall outside the limits. For analytical measurements reported as "nondetect" or below the method detection limit, the practical quantitation limit (which is between three and ten times the method detection limit) is set as the upper threshold. An investigation is prompted by reviewing the sampling process and verifying that the data quality objectives were met. The data are qualified accordingly and documented when the analytical results indicate matrix contamination, method problems encountered during analysis, or an inconsistent sampling is identified. All analytical results are included in the charts, but excluded in establishing control limits if a known error has been identified. Including outliers in calculating control limits generates a range of values too broad or too small.

# 6.5 Data Comparisons

Comparisons between data sets may be performed using standard statistical tests. The selection of the specific test is dependent upon the relative power of the test and the degree to which the underlying requirements of the test are met. In addition to tests comparing data from distinct locations and times, trend analyses may be performed on time series where sufficient data exist. A 95 percent confidence level will be used for the final interpretation of DMP results. A 99 percent confidence level may be used for the radiological monitoring program.

# 6.6 Laboratory Procedures

Environmental sampling plans and procedures used to obtain quality results for WIPP are contained and/or described in the following documents:

- WIPP Groundwater Monitoring Program Plan (WP 02-1)
- The environmental monitoring procedures of the WP 02-EM series
- The VOC monitoring plans and procedures of the WP 12-VC series
- Radiochemistry Quality Assurance Plan (WP 12-RL.01)
- Nuclear Waste Partnership LLC Quality Assurance Program Description (WP 13-1)

WIPP has analytical capabilities as well as subcontracted analytical support. Each laboratory is responsible for maintaining an approved QA program for each of the programs discussed in section 5.0.

## 6.7 Sample Handling

## Sample Identification and Tracking

There is a sample identity code used to uniquely identify environmental samples collected. Many of the environmental monitoring subprograms use a code containing sample-specific information used to accurately identify sample type, sample location, date, and sequence of sampling event, as described in *Administrative Processes for Environmental Monitoring and Hydrology Programs* (WP 02-EM3001). The VOC, hydrogen, and methane monitoring program (WP 12-VC.01, *Volatile Organic Compound Monitoring Plan*), and the groundwater GMP (WP 02-1) uses a different system of sample identification. A detailed description of the sample identification for radiological and nonradiological samples, including sample identification, calculations, computer inputs, and other applicable reviews, are described in environmental sampling procedures. Field data sheets are also maintained in accordance with procedures. The sample tracking is performed from "cradle to grave."

# Sampling Schedule

The sample type, location, and frequency of collection are noted in table 5-1. The sampling schedule at WIPP is based on waste composition, climate, and demography.

#### **Environmental Activity Levels**

During operations, TRU wastes will remain in sealed containers. Therefore, radionuclide levels in environmental samples are expected to remain at background during operations. Environmental samples are collected in accordance with accepted practices and widely recognized methodologies and criteria for environmental monitoring (e.g., the environmental monitoring procedures of the WP 02-EM series).

## Packaging and Shipping of Samples Off-Site

Environmental samples sent off-site for analysis are packaged and shipped in accordance with transportation regulations and specific sampling procedures. These procedures outline the chain-of-custody requirements that ensure the integrity of samples. WIPP does not handle high-activity samples in the environmental monitoring programs. Contract laboratories are required to follow QA/QC procedures to ensure that cross-contamination between high and low activity samples will not occur.

The laboratory must be approved through a NWP evaluation to be put on the NWP qualified supplier list before proceeding with strict QA laboratory evaluations. The quality of the data from contract analytical laboratories is verified by (1) participation in interlaboratory cross-checks, when feasible, (2) duplicate and blank sample analysis, and, (3) occasional comparison of results from sample duplicates or splits.

## 7.0 QUALITY ASSURANCE

This section defines the policies and procedures that have been implemented at WIPP to provide confidence in the quality of environmental data. QA practices that cover monitoring activities at WIPP are consistent with applicable elements of the 18-element format in ANSI/ASME [American National Standards Institute/American Society of Mechanical Engineers] NQA-1 [Nuclear Quality Assurance] (ANSI, 1989).

WP 13-1 defines QA requirements and responsibilities that apply to NWP. The format of the QAPD is based on the QA criteria of 10 CFR §830.122, "Quality Assurance Criteria." The NWP QAPD also addresses certain EPA QA requirements extracted from the EPA's QA/G-5, Guidance for Quality Assurance Project Plans (EPA, 2002). The NWP QAPD contains requirements that apply to environmental data operations (i.e., compliance activities associated with collection and analysis of environmental samples, including data reduction, handling, reporting, and records management).

A comprehensive QA program has been implemented to ensure that the data collected are representative of actual concentrations in the environment. Each contract laboratory is responsible for maintaining an approved QA program detailing the following:

- Routine calibration of instruments
- Frequent source and background checks (as applicable)
- Routine yield determinations of radiochemical procedures (as applicable)
- Replicate/duplicate analyses to check precision
- Standard and spike analyses to check accuracy
- Expiration of reagents to ensure that chemical purity, which could affect the results of the analytical process, is not compromised

The accuracy of chemical or radiochemistry analysis is ensured through the use of standards traceable to the National Institute of Standards and Technology and participation in a performance evaluation program, as feasible.

## 7.1 Goal

The NWP QA policy sets a goal to perform all work in such a manner that the required quality is attained or exceeded. To attain this goal, NWP has developed and implemented a formal QA program that is tailored for activities associated with receipt of TRU waste, including operational safety, environmental compliance, and performance assessment.

# 7.2 Program Elements/Criteria

The specific WIPP QA program elements/criteria that are applicable to the EMP are provided in the 10 CFR §830.122 criteria. These elements establish the applicable QA requirements that are required for compliance activities associated with the collection and analysis of environmental samples, including data analysis, handling, reporting, and records management.

## 7.2.1 Program

WIPP environmental monitoring and laboratory program documents and statements of work address specific environmental data operations as required by the QAPD. Environmental data operations project descriptions incorporate the following elements, as appropriate:

- Data accuracy (i.e., the degree to which data agree with an accepted reference or true value)
- Data precision (i.e., a measure of agreement between comparable data gathered or developed under similar conditions expressed in terms of a standard deviation)
- Data representativeness (i.e., the degree to which data accurately and precisely represent a characteristic of a population, a parameter, variations at a sample point, or environmental conditions)
- Data completeness (i.e., a measure of the amount of valid data obtained compared to the amount that was expected)
- Data comparability (i.e., a measure of the confidence with which one data set can be compared to another)
- Data reproducibility (i.e., a measure of the variability among measurements of the same sample by different laboratories)
- Data validation (i.e., a systematic process for reviewing a body of data against a set of criteria to provide assurance that the data are adequate for their intended use)
- Data verification (i.e., a systematic process for reviewing a body of data to verify completeness)

## 7.2.2 Personnel Training and Qualification

The WIPP training program has been designed to ensure that personnel performing work are capable of performing their assigned task proficiently. Personnel who perform work that requires special skills or abilities are required to meet the qualification requirements for that specific task unless directly supervised by a qualified person.

## 7.2.3 Quality Improvement

The quality improvement process has been established and implemented to improve quality and provide corrective action procedures. Corrective action and nonconformance procedures for activities associated with environmental data collection are identified in environmental monitoring and laboratory program documents and statements of work. The following elements are addressed:

- Predetermined limits for data acceptability beyond which corrective action is required
- Process for tracking, verification, and closeout
- Identification of individuals responsible for initiating corrective action and individuals responsible for verifying and approving implementation of the corrective action

Corrective action may be initiated through routine operations, performance audits, system audits, inter/intralaboratory comparison studies, or performance demonstrations conducted by the DOE Carlsbad Field Office.

#### 7.2.4 Documents and Records

Procedures are established that control the preparation, review, approval, issuance, use, and revision of documents that establish policies, prescribe work, specify requirements, establish design, or that are being used for the performance of quality-related activities. Procedures are also in place to ensure that records are specified, prepared, reviewed, approved, and maintained to accurately reflect completed work. This process is described in WP 15-RM, WIPP Records Management Program. The WIPP records management program provides a project wide records management system that coordinates the collection, maintenance, identification, and preservation of WIPP records.

Records generated through environmental monitoring activities are controlled and maintained in accordance with WP15-RM. This document also provides the interpretations and the guidance necessary to meet the records management requirements for the creation, maintenance, use, and disposition of records that document and support the WIPP mission.

Complete, accurate, and auditable environmental monitoring program records will be maintained. The NWP records inventory and disposition schedule will govern environmental monitoring records management.

## 7.2.5 Work Processes

Work is performed to established technical standards and administrative controls. The design of sampling methodology, use of equipment, and required processes are documented and approved. The following requirements for sample design are addressed in environmental monitoring program documents:

- Description of techniques or guidelines used to select sampling sites
- Specific sampling procedures to be used
- Charts, flow diagrams, or tables delineating sampling program operations
- A description of containers, procedures, reagents, etc., used for sample collection, preservation, transportation, and storage
- Special conditions for the preparation of sampling equipment and containers to avoid sample contamination
- Sample preservation methods and holding times
- Time considerations for shipment of samples to the laboratory
- Sample custody or chain-of-custody procedures
- Forms, notebooks, databases, and procedures to be used to document sample history, sampling conditions, and required analyses

The sample size for environmental samples must be large enough to meet minimum detectable activity requirements and minimize counting uncertainties without excessively long count times. If possible, sufficient sample should be available for reanalyses or confirmation of results as well as to analyze one duplicate sample per batch. The analytical laboratory may request additional sample volume or provide specific collection directions in addition to the routine field procedure protocols for specific media.

Samples collected for environmental compliance activities or for site validation are controlled by approved chain-of-custody procedures. The actual practices used are documented. The following sample custody procedures are specified in the environmental monitoring program documents.

- For field sampling operations:
  - Requirements for preparation of reagents or supplies which become an integral part of the sample

- Forms for recording the location and specific considerations associated with sample acquisition
- Specific sample preservation methods
- Sample labels containing all information necessary for effective sample tracking
- For laboratory operations:
  - Identification of responsible party to act as sample custodian at the laboratory facility authorized to sign for incoming field samples, to obtain documents of shipment, and to verify the data entered onto the same custody records
  - A laboratory sample custody log consisting of serially numbered standard lab-tracking report sheets
  - Specification of laboratory sample custody procedures for sample handling, storage, and disbursement for analysis

Custody records are treated as permanent QA records by the recipient upon final transmission of the analytical data.

Requirements for calibration are documented and include:

- A written description of the calibration process used for major measurement parameters
- Frequency of calibration
- Calibration standards to be used, as well as their sources and traceability

Environmental monitoring and laboratory program documents contain required preventive maintenance of equipment used for collection and measurement of environmental data and identify processes for controlling the analyses of samples collected for environmental data operations activities.

## 7.2.6 Design

The design of sampling methodologies is documented and approved. Requirements for sample design are addressed in environmental program documents as listed in section 7.2.5 in addition to requirements for verification and validation of calculations and sample results by independent personnel.

#### 7.2.7 Procurement

The control of procurement documents ensures that procured items and services meet established requirements and specifications. Basic procurement requirements include:

- Applicable design specifications and other order requirements are referenced in documents for procurement of items and services
- Supplier has a QA program consistent with applicable requirements
- Procurement actions be performed in accordance with written procedures that describe the actions involved in the preparation, review, approval, control, and changes of procurement documents

## 7.2.8 Inspection and Acceptance Testing

Inspection and acceptance testing of specified items and processes are conducted using established acceptance and performance criteria.

Equipment used for inspections and tests are calibrated and maintained in accordance with procedures and statements of work. These documents describe the calibration process, calibration frequency, and calibration standards to be used, as well as their sources and traceability.

## 7.2.9 Management Assessment

Senior management assembles input from the following sources to form the basis of management assessment:

- Line management's self-assessment reports
- Independent assessment reports
- Corrective action reports, including conditions adverse to quality, nonconformance reports, program deficiency reports, audit reports, and requests for corrective action

Following the assessment, the effectiveness of the QA program is documented. Further, areas for quality improvement (for significant nonconformances or high-risk items/activities), preventive or corrective actions, milestones for completion, responsibility assignments, trend analysis, and lessons learned are documented.

# 7.2.10 Independent Assessment

Independent assessments are performed to verify procedure compliance and are also used to prove independent oversight of the self-assessment process performed by line management. Independent assessments focus on improving items and processes by emphasizing line organization's achievement of quality. Results from independent assessments are transmitted to senior management as input for determining the effectiveness of the integrated QA program. In this regard, personnel performing independent assessments act in a management advisory function.

#### **REFERENCES**

#### DOCUMENT NUMBER AND TITLE

10 CFR §830.122. "Quality Assurance Criteria." Code of Federal Regulations, Washington, D.C., Office of the Federal Register, National Archives and Records Administration.

29 CFR §1910.1000. "Occupational Safety and Health Standards: Air Contaminants." Code of Federal Regulations, Washington, D.C., Office of the Federal Register, National Archives and Records Administration.

40 CFR Part 61, Subpart H. "National Emissions Standards for Emissions of Radionuclides Other Than Radon From Department of Energy Facilities." Code of Federal Regulations, Washington, D.C., Office of the Federal Register, National Archives and Records Administration.

40 CFR Part 194. "Criteria for the Certification and Recertification of the Waste Isolation Pilot Plant's Compliance with the 40 CFR Part 191 Disposal Regulations." Code of Federal Regulations, Washington, D.C., Office of the Federal Register, National Archives and Records Administration.

40 CFR Part 264. "Standards for Owners and Operators of Hazardous Waste Treatment, Storage, and Disposal Facilities." Code of Federal Regulations, Washington, D.C., Office of the Federal Register, National Archives and Records Administration.

20.4.1 New Mexico Administrative Code. Title 20, *Hazardous Waste Management*. New Mexico Administrative Code, Santa Fe, New Mexico.

ANSI, 1989. *Quality Assurance Program Requirements for Nuclear Facilities*. ANSI/ASME NQA-1, 1989 Edition. American Society of Mechanical Engineers, New York, New York.

Corley, J. P., D. H. Denham, R. E. Jaquish, D. E. Michels, A. R. Olsen, and D. A. Waite, 1981. *A Guide for Environmental Radiological Surveillance at DOE Installations*. DOE/EP-0023. Washington, D.C., U.S. Department of Energy.

DOE, 1980. Final Environmental Impact Statement, Waste Isolation Pilot Plant. DOE/EIS-0026, Vols. 1 and 2. Washington, D.C., U.S. Department of Energy.

DOE 1988, *General Environmental Protection Program.* DOE Order 5400.1. Washington, D. C., U.S. Department of Energy. [Archive]

DOE, 1989. Operational Environmental Monitoring Plan for the Waste Isolation Pilot Plant. DOE/WIPP-88-025. Carlsbad, New Mexico, Waste Isolation Pilot Plant, U.S. Department of Energy.

DOE, 1991. Environmental Regulatory Guide for Radiological Effluent Monitoring and Environmental Surveillance. DOE/EH-0173T. Washington, D.C., U.S. Department of Energy.

#### REFERENCES

## DOCUMENT NUMBER AND TITLE

DOE, 1992a. Statistical Summary of the Radiological Baseline for the WIPP. DOE/WIPP-92-037. Carlsbad, New Mexico, Waste Isolation Pilot Plant, U.S. Department of Energy.

DOE, 1992b. Summary of the Salt Impact Studies at the WIPP, 1984 to 1990. DOE/WIPP-92-038. Carlsbad, New Mexico, Waste Isolation Pilot Plant, U.S. Department of Energy.

DOE, 1992c. A Study of Disturbed Land Reclamation Techniques for the WIPP. DOE/WIPP-92-039. Carlsbad, New Mexico, Waste Isolation Pilot Plant, U.S. Department of Energy.

DOE, 1992d. Background Water Quality Characterization Report for the WIPP. DOE/WIPP-92-013. Carlsbad, New Mexico, Waste Isolation Pilot Plant, U.S. Department of Energy.

DOE, 1993. Radiation Protection of the Public and the Environment, DOE Order 5400.5, Change 2. Washington, D.C., U.S. Department of Energy. [Archive]

DOE, 1997. Environmental Measurement Laboratory Procedures Manual. HASL-300, 28th Edition. New York, New York, U.S. Department of Energy.

DOE, 1998. Waste Isolation Pilot Plant RCRA Background Groundwater Quality Baseline Report. DOE/WIPP-98-2285. Carlsbad, New Mexico, Waste Isolation Pilot Plant, U.S. Department of Energy.

DOE, 2008. *Environmental Protection Program*, DOE Order 450.1A, Washington, D.C., U.S. Department of Energy. [Archive]

DOE, 2010. Waste Isolation Pilot Plant Land Management Plant. DOE/WIPP-93-004, Reprint 11/17/2010. Carlsbad, New Mexico, Waste Isolation Pilot Plant, U.S. Department of Energy.

DOE, 2011a. Waste Isolation Pilot Plant Documented Safety Analysis. DOE/WIPP-07-3372, Revision 3, May 2011. Carlsbad, New Mexico, Waste Isolation Pilot Plant, U.S. Department of Energy.

DOE, 2011b. *Departmental Sustainability*. DOE Order 436.1, May 2011. Washington, D.C., U.S. Department of Energy.

DOE, 2011c. Radiation Protection of the Public and the Environment. DOE Order 458.1, Chg. 2, June 2011. Washington, D.C., U.S. Department of Energy.

DOE, 2011d. Waste Isolation Pilot Plant Annual Site Environment Report for 2010. DOE/WIPP-11-2225, September 2011, Carlsbad, New Mexico, Waste Isolation Pilot Plant, U.S. Department of Energy. [Or latest published version]

DP-831. WIPP Discharge Permit. New Mexico Environment Department, Santa Fe, New Mexico.

#### **REFERENCES**

#### DOCUMENT NUMBER AND TITLE

EPA, 1994. Contract Laboratory Program Volatile Organics Analysis of Ambient Air in Canisters (Draft). Washington, D.C., U.S. Environmental Protection Agency.

EPA, 1999. TO-15, Determination of Volatile Organic Compounds (VOCs) in Ambient Air Collected in Specially Prepared Canisters and Analyzed by Gas Chromatography/Mass Spectrometry (GC/MS). EPA 625/R-96/010b. Center for Environmental Research Information, Office of Research and Development. Cincinnati, Ohio.

EPA, 2000. *Meteorological Monitoring Guidance for Regulatory Modeling Applications*. EPA-454/R-99-005. Washington, D.C., U.S. Environmental Protection Agency.

EPA, 2002. EPA QA/G-5, *Guidance for Quality Assurance Project Plans*, EPA/240/R-02/009. December 2002. Washington, D.C., U.S. Environmental Protection Agency.

ISO, 2004. ISO 14001. Environmental Management Systems – Specification with Guidance for Use. 2004. International Organization for Standardization, Geneva, Switzerland.

IT Corporation, 2000. Waste Isolation Pilot Plant RCRA Background Groundwater Quality Baseline Update Report. November 2000. Albuquerque, New Mexico.

Mercer, J. W., 1983. *Geohydrology of the Proposed Waste Isolation Pilot Plant Site, Los Medanos Area, Southeastern New Mexico*. U.S. Geological Survey, Water-Resources Investigations Report 83-4016.

New Mexico Environment Department. Hazardous Waste Facility Permit, No. NM4890139088-TSDF. Santa Fe, New Mexico.

Powers, D. W., S. J. Lambert, S. E. Shaffer, L. R. Hill, W. D. Weart (editors), 1978. Geological Characterization Report, Waste Isolation Pilot Plant (WIPP) Site, Southeastern New Mexico. Sandia National Laboratories Report SAND 78-1596, Vols. 1 and 2. Albuquerque, New Mexico, Sandia National Laboratories.

WP 02-1, WIPP Groundwater Monitoring Program Plan.

WP 02-EM.01, WIPP Meteorological Program.

WP 02-EM1001, Sewage Lagoon and Infiltration Controls Sampling.

WP 02-EM1010, Field Parameter Measurements and Final Sample Collection.

WP 02-EM1009, Soil Sampling.

WP 02-EM1011, Biotic Sampling.

WP 02-EM1012, Airborne Particulate Sampling.

WP 02-EM1014, Groundwater Level Measurement.

WP 02-EM1017, Surface Water and Sediment Sampling.

## REFERENCES

## DOCUMENT NUMBER AND TITLE

WP 02-EM1019, Vegetation Sampling.

WP 02-EM1024, EM&H Field Work and Implementation of the Land Use Request.

WP 02-EM3001, Administrative Processes for Environmental Monitoring and Hydrology Programs.

WP 12-5, Waste Isolation Pilot Plant Radiation Safety Manual.

WP 12-RL.01, Radiochemistry Quality Assurance Plan.

WP 12-VC.01, Volatile Organic Compound Monitoring Plan.

WP 13-1, Nuclear Waste Partnership LLC Quality Assurance Program Description.

WP 15-RM, WIPP Records Management Program.